Wayfinding Project 2019/2020 Update

City of Deer Park Parks and Recreation



Project Summary

History

Repairs

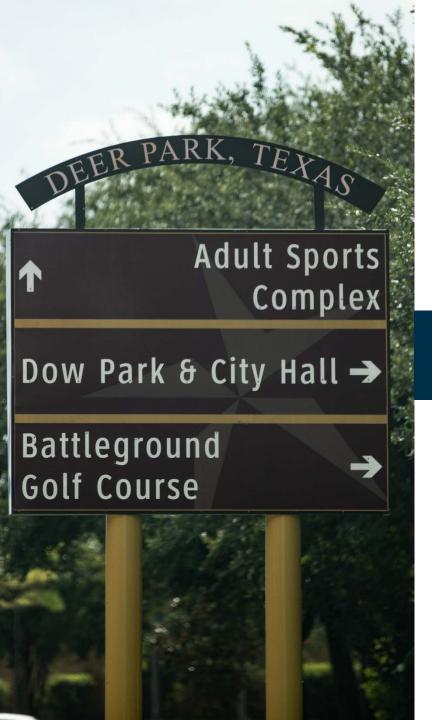
- Park signs were susceptible to vandalism
- It was discovered that wayfinding signs were falling apart
- Significant repairs needed to occur due to signs not being built to specification

Construction issues

- Sign piers not built to handle wind load according to specs
- Utility easement and location conflicts

Phase I status

- All repairs have been made
- The correct piers have been poured to meet code guidelines
- All utility conflicts have been corrected



East Boulevard




San Augustine & Peyton Place



Community Center

San Augustine (Next to Wilshire Apartments)



Center Street

(Adjacent to Shell Federal)

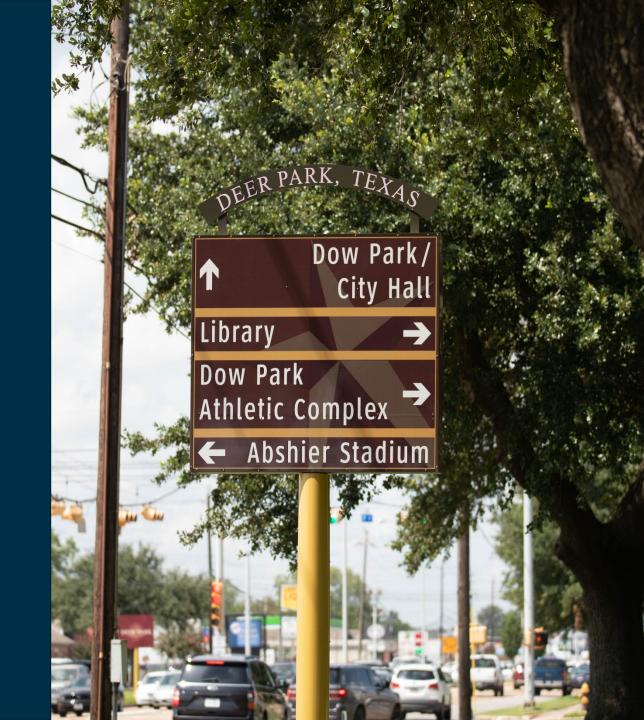




Center Street and San Augustine

Center Street

(Located at the Public Library)





Center Street

(Located at Deer Park Lumber)



Center Street & Pasadena Boulevard

Center Street & X X Street





Center Street 8 P street

Center
Street &
San Augustine





Georgia & 13th Street

(Adjacent to Pipefitters Local Union)



Georgia Avenue & 13th Street



Wynfield Park





College Park



Runningbrook Park



Terrace Park

Phase 1 Recap

- 15 Wayfinding Signs
 - 3 primary signs
- 12 secondary signs

4 Monument Signs

- College Park
- Wynfield Park
- Runningbrook Park
- Terrace Park

Cost Factor Total = \$166,520

- Design phase 1 cost = \$25,000
- 3 primary signs at \$6,600 each = \$19,800
- 12 secondary signs at \$3,600 each = \$43,200
- 4 monument entry signs at \$14,750 = \$59,000
- Change order phase 1 signs = \$11,475
- Monument Repairs = \$3,595

• Monument Cabinet = \$4,450

Phase 2 Proposed

- 25 Wayfinding Signs
- Discussion on sign locations will determine the primary, secondary, tertiary sign amounts
- 2 Large Monument Signs
- City Hall Double Monument
- Police Department Double Monument

Next Steps